This document is shared for the purposes of learning legacy. It is a snapshot in time and hence many of the links within the document will become obsolete over time. Some links will refer to a document storage location that isn't accessible. Users should refer to the learning legacy website where these documents may be published separately.



# Crossrail archaeology Bedlam Burial Project Design

Document Number: CRL1-XRL-Z-RGN-CRG03-50002

#### **Document History:**

Revision:	Date:	Prepared by:	Checked by:	Approved by:	Reason for Issue:
1.0	07-05-15		0		Acceptance
2.0	26-05-15		2		Acceptance

_/		lecal is to be used for submitted documents requiring acceptance by CRL,				
G.	Code 1.	Accepted. Work May Proceed				
	Code 2.	Not Accepted. Revise and resubmit.				
		Work may proceed subject to incorporation of changes indicated				
	Code 3.	Not Accepted. Revise and resubmit. Work may not proceed				
	Code 4.	Received for information only. Receipt is confirmed				
viewed/A						
(signature						
int Name		Date: M Localist				

This document contains proprietary information. No part of this document may be reproduced without prior written consent from the chief executive of Crossrail Ltd.

Document uncontrolled once printed. All controlled documents are saved on the CRL Document System

© Crossrail Limited

RESTRICTED







# **Contents**

1	Proje	ct outline	3
	1.1	Background:	3
	1.2	Aim of the project:	3
	1.3	Method:	3
	1.4	Primary sources:	
	1.5	Secondary Sources:	5
	1.6	The scope of the project:	5
	1.7	Outcome:	5
2	Proje	ct management	
	2.1	Volunteer recruitment:	6
	2.2	Volunteer supervision:	6
	2.3	Overall Project management:	6
	2.4	Data management and output:	6
3	List o	f Parishes	
	3.1	City of London	10
	3.2	Without the City walls	13
	3.3	Middlesex and Surrey	13
	3.4	Westminster	14
	3.5	Other (not shown on the map)	14
4	Biblio	graphy	14
	4.1	Secondary literature on Bedlam burial ground/New Churchyard:	14
	4.2	Death and the City in Post-Medieval Europe:	15
5	Figure	es and Photos	18
6	Appe	ndices	21



## 1 Project outline

#### 1.1 Background:

The Bedlam burial ground or 'New Churchyard' was established in 1569 by Lord Mayor Thomas Rowe, as an 'overflow' cemetery to help the parishes in the City cope with the overcrowding of their churchyards, due to outbreaks of the plague. The burial ground is well-known, because it was located next to Bethlem hospital for the mentally ill. Even though the hospital moved to Moorgate in 1676, the burial ground remained in use until sometime in the first quarter of the 18th century. The present location of the burial ground is below the Western End of Liverpool Street (Fig. 2&3).

The Crossrail project is going to connect east and west London with a 21 km long train tunnel running underneath the city. A new Crossrail ticket hall at Liverpool Street will require an excavation of a large part of the Bedlam burial ground in the beginning of 2015. Parts of this burial ground have already been excavated in 1985 (Fig. 4) and more recently in 2012. The 2015 excavation shall be carried out by Crossrail working with Museum of London Archaeology (MoLA) and is expected to recover around 3000 interments from this post-medieval burial ground.

#### 1.2 Aim of the project:

The identification of interred individuals is difficult, because the Bedlam burial ground was an extra-parochial burial ground and therefore did not have its own parish register and burial record. The individual parishes recorded the burial of their parishioners in their own records, even if they were buried somewhere else (Fig. 5). The excavations in 1985 and 2012 have also found few surviving grave markers or readable coffin plates to aid the identification process (Fig. 6). Hence, this project aims to compile a burial register for the Bedlam burial ground in order to find out who was buried there and where they came from. The knowledge generated from this project will be a useful source of reference for future excavation and research. Furthermore, this is a great opportunity for people to become involved in the archaeological excavations brought about by the Crossrail project.

#### 1.3 Method:

The project is proposed to be a crowd-sourced volunteer project led by the archaeology team intern at Crossrail. The project will bring together people, who are interested and motivated to study the various parish records for references to the Bedlam Burial ground/New Churchyard. Working together will not only make the task less daunting, it will also give people the opportunity to learn from each other about relevant research areas such as history, archaeology, genealogy, palaeography etc.

Volunteers will not need any prior knowledge to participate in this research project, as they will receive guidance and introductory training on important aspects such as working with manuscripts, palaeography, the use of databases etc. There will be an online forum on the Crossrail website, where the volunteers can enter their findings into the database, discuss

Page 3 of 22



issues and get in touch with each other. (https://comms.crossrail.co.uk/connect.ti/CrossrailBedlamBurialRegister)

Excel forms and hardcopies of the database will also be available to the volunteers in case they would like to work offline. These can be posted to Marit Leenstra at Desk R1/15, Floor 29, 25 Canada Square, London E14 5LQ or e-mailed to maritleenstra@crossrail.co.uk.

It is envisioned that each volunteer will focus on a number of parish records, which he/she will study in detail for references to the Bedlam burial ground/New Churchyard. The parishes will be divided fairly in discussion with the volunteers, as some may want to experience working in the different London archives and others might prefer working from home using the Ancestry.com website.

The volunteers are encouraged to further explore the data and use it for additional research if they please eg. Trace ancestors, cross-reference the Bethlem hospital records with the bedlam burial database, study wills, Vestry minutes etc. The results can be sent to Crossrail where they can be used by the team who will analyse the excavation data to add valuable detail to the final reports.

#### 1.4 Primary sources:

Most London parish records are held by the London Metropolitan Archives (LMA) in Clerkenwell. It is free to apply for a history card to access the LMA. Moreover, the LMA cooperates with Ancestry.co.uk and has scanned most of its manuscripts. Ancestry.co.uk is available for free use on-site in the LMA and for a subscription fee off-site. For volunteers, who are not able to access the LMA, Crossrail will be able to fund a month's subscription to Ancestry, so that they can work from home as well. Manuscripts that have not been scanned are available on microfilm at the LMA.

The Harleian Society has transcribed and published many of London's parish records and some of these are now digitised and reely available online (http://www.heraldry-online.org.uk/HarleianPublications2.htm). The ones that have not been digitised are available in book form at the LMA in their reference section.

Some of the records for Westminster parishes are held by the Westminster Archive Centre (WAC) and are available on microfilm. It is also free to sign up for the Westminster Libraries and Archives. The burial records of the City of Westminster before 1800 have not been digitised and hence the manuscripts/microfilm can only be consulted from the WAC.

The LMA, Ancestry.com and WAC will be the main sources for accessing the parish burial records. The National Archives, British Library and Wellcome Trust might hold relevant information on burial practices and general background information on the site, but we will only consult these sources if the research leads there.

It is very important to consistently reference the sources we use, not only to make sure we can retrace and check our data, but also to give recognition to the libraries and archives that were used for this project.



### 1.5 Secondary Sources:

The volunteers are encouraged to read some secondary literature about the Bedlam burial ground to familiarise themselves with the topic of the project. A bibliography can be found below with important titles emphasised in bold. A very interesting and informative read is 'The Dead and the Living in Paris and London, 1500-1670' by Vanessa Harding. Two copies of her book are available in the reference section of the Guildhall library. Vanessa Harding is a professor specialising in London's History at Birkbeck College. She has also written several papers of interest to this project listed at http://www.bbk.ac.uk/history/our-staff/full-time-academic-staff/professor-vanessa-harding.

## 1.6 The scope of the project:

The Bedlam burial ground was an extra-parochial burial ground, created to relieve the overcrowded parish burial grounds within the city. Hence, this means that the main focus of this project will be on the City of London's registers. However, parishes in the City of Westminster, the Covent Garden and Soho area may also have used this burial ground, as they were in need of more space to bury their dead.

Most parishes outside the walls such as those North of the walls (Clerkenwell, Hackney, Islington) and those South of the river (Southwark and Bermondsey), probably had enough space to bury their dead and were not in need of the Bedlam burial ground. However, we will look at some of these areas to see if this is correct.

Figure 1 is a map of the London parishes around 1664 and is a good guideline for this research. The list with all the parishes included in this study is presented below Fig.1. This list has been composed on the basis of the relevance of the location and burial records of the parishes. However, this list is also a guideline and the volunteers are welcome to add to this list if they think certain parish, church or worknouse records needs to be explored, as some non-conformist registers are also available from Ancestry.com, the LMA and WAC.

#### 1.7 Outcome:

The outcome will be a comprehensive burial database of the Bedlam burial ground, accessible to anyone who is interested. The database will also be useful tool for MoLA during the excavation and post-excavation stage of the Bedlam burial ground. A successful outcome of this pilot crowd-sourcing scheme will possibly lead to more of these activities in the future.



## 2 Project management

#### 2.1 Volunteer recruitment:

Volunteers will be recruited primarily through the Crossrail CSD database. This database holds the external, non-business contacts of Crossrail. Some contacts have already indicated that they are interested in hearing about new archaeology projects. Crossrail's archaeology team intern will draft up the announcement with the help of events co-ordinator and publication officer. Marit will manage the responses through an e-mail account, dedicated to the project. Crossrail head of Marketing and the events coordinator will aid her in these tasks.

#### 2.2 Volunteer supervision:

The archaeology intern will oversee the project and is the primary contact person for the volunteers. The volunteers receive the training and information they need during a training session on the 4<sup>th</sup> of June in 25 Canada Square, Canary Wharf, Moreover, The archaeology intern will validate the volunteers' results by checking their sources and tracking possible mistakes/inconsistencies in the database. Office hours will be Monday to Wednesday from 9 a.m. to 5 p.m. The intern will receive the assistance of Crossrail's events co-ordinator to organise meeting spaces for the training session and a final thank you event.

#### 2.3 Overall Project management:

Crossrail's project archaeologist will oversee the progress of the project and will supervise the intern for the duration of the project. The project archaeologist is the primary contact person and in charge of insuring the project is run according to Crossrail's guidelines and regulations.

#### 2.4 Data management and output:

The data collected by the volunteers needs to be managed and eventually published in an appropriate format. The archaeology intern will be in charge of verifying the data and the maintenance of the database. Sources will be referenced correctly in order to make the finished database publicly available online. Crossrail's new media officer will help to launch the database online in an appropriate format. The Bedlam burial database needs to be archived after the conclusion of the project; advice from MoLA and LAARC will be sought on this matter.



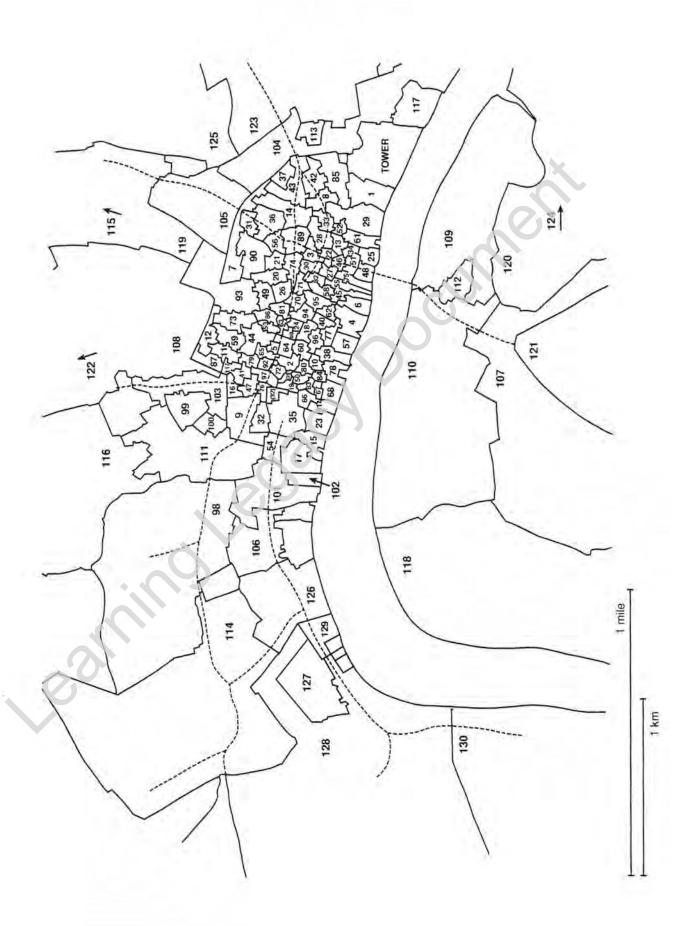
Project Design	5 Weeks	31 <sup>st</sup> of March '14	5 <sup>th</sup> of May '14	Al
Crowd sourcing Phase 1: contacting potential volunteers	2 Weeks	29 <sup>th</sup> of April '14	16 <sup>th</sup> of May '14	AI/PA/EC/PO
Crowd sourcing Phase 2: selecting volunteers	5 Days	17 <sup>th</sup> of May '14	21 <sup>st</sup> of May '14	AI/PA/EC
Preparing Volunteer Training	4 Weeks	12 <sup>th</sup> of May '14	4 <sup>th</sup> of June '14	Al
Volunteer Training Session	2 Hours	4 <sup>th</sup> of June '14 15:00	4 <sup>th</sup> of June '14 17:00	AI/PA
Project Execution	10 ½ Weeks	4 <sup>th</sup> of June '14	16 <sup>th</sup> of August '14	Al
Data Verification and Finalising Database	3 months	16 <sup>th</sup> of August '14	19 <sup>st</sup> of December '14	Al
Initial analysis of the data	4 Weeks	27 <sup>th</sup> of October '14	31 <sup>st</sup> of December '14	Al
Database launch	N/A	2 <sup>nd</sup> of February '15		МО
Thank You Event	2 hours	9 <sup>th</sup> of March '15		AI/PA/C502



#### Agents:

- Archaeology intern (AI)
- Project Archaeologist (PA)
- Events Co-ordinator (EC)
- Publications Officer (PO)
- Media Officer (MO)
- C502







#### 3 List of Parishes

London parishes 16th and 17th century (based on John Strype's 'A Survey of the Cities of London and Westminster' and Vanessa Harding's 'the Dead and the Living in Paris and London')

#### 3.1 City of London

- 1. All Hallows Barking (by the Tower)
- 2. All Hallows Bread Street
- 3. All Hallows Gracechurch (Lombard Street)
- 4. All Hallows the Great
- 5. All Hallows Honey Lane
- 6. All Hallows the Less
- 7. All Hallows London Wall
- 8. All Hallows Staining
- 9. Grey Friars/Christ Church Newgate Street
- 10. Holy Trinity the Less
- 11. St Alban Wood Street
- 12. St Alphage
- 13. St Andrew Hubbard
- 14. St Andrew Undershaft
- 15. St Andrew by the Wardrobe
- 16. St Anne Aldersgate (St Anne and Agnes)
- 17. St Anne Blackfriars
- 18. St Antholin
- 19. St Augustine Watting Street
- 20. St Bartholomew Exchange
- 21. St Benet Fink
- 22. St Benet Gracechurch St
- 23. St Benet Paul's Wharf
- 24. St Benet Sherehog
- 25. St Botolph Billingsgate
- 26. St Christopher le Stocks
- 27. St Clement Eastcheap
- 28. St Dionis Backchurch
- 29. St Dunstan in the East (by the Tower)

Page 10 of 22



- 30. St Edmund Lombard Street
- 31. St Ethelburga
- 32. St Faith
- 33. St Gabriel Fenchurch
- 34. St George Botolph Lane
- 35. St Gregory
- 36. St Helen Bishopsgate
- 37. St James Duke's Place
- 38. St James Garlickhithe
- 39. St John the Evangelist
- 40. St John Walbrook
- 41. St John Zachary
- 42. St Katherine Coleman Street
- 43. St Katherine Cree
- 44. St Lawrence Jewry
- 45. St Lawrence Pountney
- 46. St Leonard Eastcheap
- 47. St Leonard Foster Lane
- 48. St Magnus the Martyr
- 49. St Margaret Lothbury
- 50. St Margaret Moses
- 51. St Margaret Bridge Street (New Fish Street)
- 52. St Margaret Pattens
- 53. St Martin Ironmonger Lane
- 54. St Martin Ludgate
- 55. St Martin Organ
- 56. St Martin Outwich
- 57. St Martin in the Vintry
- 58 St Mary Abchurch
- 59. St Mary Aldermanbury
- 60. St Mary Aldermary
- 61. St Mary at Hill
- 62. St Mary Bothaw
- 63. St Mary Colechurch
- 64. St Mary le Bow

#### Page 11 of 22



- 65. St Mary Magdalen Milk Street
- 66. St Mary Magdalen Old Fish Street
- 67. St Mary Mounthaw
- 68. St Mary Somerset
- 69. St Mary Staining
- 70. St Mary Woolchurch
- 71. St Mary Woolnoth
- 72. St Matthew Friday Street
- 73. St Michael Bassishaw
- 74. St Michael Cornhill
- 75. St Michael Crooked Lane
- 76. St Michael le Querne
- 77. St Michael Paternoster (Royal)
- 78. St Michael Queenhithe
- 79. St Michael Wood Street
- 80. St Mildred Bread Street
- 81. St Mildred Poultry (Walbrook)
- 82. St Nicholas Acon
- 83. St Nicholas Cole Abbey
- 84. St Nicholas Olave
- 85. St Olave Hart Street (Crutched Friars, Mark Lane, by the Tower)
- 86. St Olave Jewry
- 87. St Olave Silver Street
- 88. St Pancras Soper Lane
- 89. St Peter Cornnill
- 90. St Peter le Poor
- 91. St Peter Paul's Wharf
- 92. St Peter Westcheap (Wood Street)
- 93 St Stephen Coleman Street
- 94. St Stephen Walbrook
- 95. St Swithin
- 96. St Thomas the Apostle
- 97. St Vedast Foster Lane



#### 3.2 Without the City walls

- 98. St Andrew Holborn (Camden)
- 99. St Bartholomew the Great
- 100. St Bartholomew the Less
- 101. St Bride's Fleet St
- 102. Bridewell precinct
- 103. St Botolph Aldersgate
- 104. St Botolph Aldgate
- 105. St Botolph Bishopsgate
- 106. St Dunstan in the West
- 107. St George Southwark
- 108. St Giles Cripplegate
- 109. St Olave Southwark
- 110. St Saviour Southwark
- 111. St Sepulchre (Christ Church) Newgate
- 112. St Thomas Southwark
- 113. Holy Trinity Minories

#### 3.3 Middlesex and Surrey

- 114. St Giles in the Fields (Camden)
- 115. St John at Hackney
- 116. St James Clerkenwell
- 117. St Katherine by the Tower
- 118. Lambeth parish
- 119. St Leonard Shoreditch
- 120. St Mary Magdalen Bermondsey
- 121. St Mary Newington
- 122. St Mary Islington
- 123. St Mary Whitechapel
- 124. Rotherhithe parish
- 125. Stepney parish



#### 3.4 Westminster

- 126. St Clement Danes
- 127. St Paul Covent Garden
- 128. St Martin in the Fields
- 129. St Mary Lutheran Church of the Savoy
- 130. St Margaret Westminster

#### 3.5 Other (not shown on the map)

St Anne Soho

St Mary le Strand

St Paul's Cathedral

St Peter ad Vincula (Tower)

St Pancras Old Church

Savoy Chapel

Temple

# 4 Bibliography

## 4.1 Secondary literature on Bedlam burial ground/New Churchyard:

Carver, J. (2012). London Crossrail: The New Churchyard AD1569 to AD1714. Proceedings of the 17th International Conference on Cultural Heritage and New Technologies. Vienna

Harding, V. (1989). "And one more may be laid there": the location of burials in early modern London. London Journal, 14, 112-29.

\_\_\_\_\_\_\_, (1992). Burial choice and burial location in later medieval London. In S. Bassett, Death in Towns, Urban responses to the dying and the dead, 100-1600 (pp. 119-35). Leicester: Leicester University Press.

\_\_\_\_\_, (1998). Burial on the margin: distance and discrimination in the early modern city. In M. Cox, Grave Concerns: death and burial in England, 1700-1850 (Vol. Research Report 113, pp. 54-64). York: CBA.

\_\_\_\_\_, (1998). Mortality and the mental map of London: Richard Smyth's Obituary. In R. Myers, & M. Harris, Medicine, mortality and the book trade (pp. 49-71). Cheam: St Paul's Bibliographies.

\_\_\_\_\_, (2000). Death in the City: mortuary archaeology to 1800. In I. Haynes, H. Sheldon, & L. Hannigan, London under ground: The Archaeology of London (pp. 272-83). Oxford: Oxbow

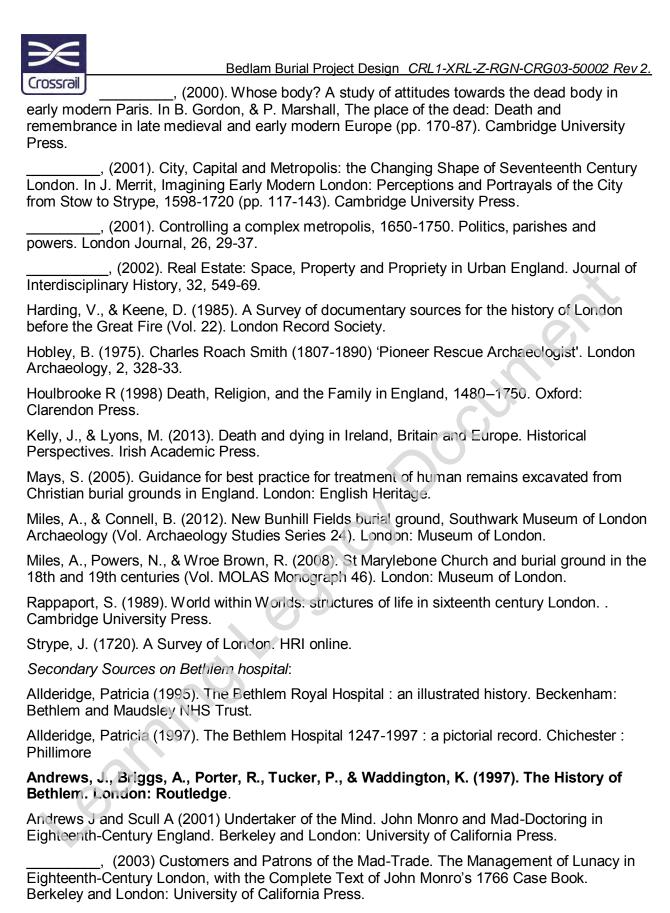
Page 14 of 22



Books.

, (2000). Memento mori: la peur de l'agonie, de la mort et des morts a Londres au XVIIe siecle. Histoire Urbaine, 2, 39-57.
, (2002). The dead and the living in Paris and London, 1500-1670 . Cambridge University Press.
, (2003). Choices and changes: death, burial and the English Reformation. In R. Gilchrist, & D. Gaimster, The Archaeology of Reformation, 1480-1580 (pp. 386-98). Maney Publishing for Society for Medieval Archaeology.
, (2005). Les vivants et les morts dans les métropoles de l'époque modern. Histoire, Economie, & Société, 1, 89-107.
, (2013). The last gasp: death and the family in early modern London in J. Kelly, & M. Lyons, Death and dying in Ireland, Britain, and Europe. Historical perspectives (pp. 77-94). Irish Academic Press.
Hunting, P.E. (1991). Broadgate and Liverpool Street Station. London: Rosehaugh Stanhope Developments plc.
4.2 Death and the City in Post-Medieval Europe:
Beier, A., & Finlay, R. (1986). London 1500-1700: the making of the metropolis. London and New York: Longman group Ltd.
Champion, J. (1993). Epidemic disease in London. Centre for Metropolitan History Working Papers Series, No.1, 35-52 London: Centre for Metropolitan History.
Gordon, B., & Marshall, P. (2000). The place of the dead: Death and remembrance in late medieval and early modern Europe. Cambridge University Press.
Hack Tuke, D. (1882). Chapters in the History of the Insane in the British Isles (2012 ed.). Fairford: Echo Library Ed.
Harding, V. (1990). The population of Early Modern London: a review of the published evidence. London Journal, 15, 11-28
, (1993). Epidemic disease in London. In J. Champion, Epidemic disease in London (Vol. Working Paper Series 1, pp. 53-64). Centre for Metropolitan History.
, (1995). Medieval documentary sources for London and Paris: a comparison. In J. Boffey, & P. King, London and Europe in the later Middle Ages (pp. 35-54). Centre for Medieval and Renaissance Studies, Queen Mary and Westfield College.
, (1995). Twenty years of writing on London History, 1975-1995: Early modern London, 1550-1700. London Journal, 20, 34-45.
, (1998). Research priorities: an historian's perspective. In M. Cox, Grave Concerns: death and burial in England, 1700-1850 (Vol. Research Report 113, pp. 205-12). York: CBA.
, (1999). Citizen and mercer: Sir Thomas Gresham and the social and political world of the city of London. In F. Ames-Lewis, Sir Thomas Gresham and Gresham College (pp. 24-37). Aldershot: Ashgate Publishing Ltd.

Page 15 of 22



Arnold, Catherine (2009). Bedlam: London and its mad. London: Pocket.

Bowen, T. (1783). An Historical Account of the Origins, Progress and Present State of Bethlem Hospital. London.

Page 16 of 22

Document uncontrolled once printed. All controlled documents are saved on the CRL Document System

© Crossrail Limited

RESTRICTED



Chambers, Paul (2009.) Bedlam: London's hospital for the mad. Hersham: Ian Allan

Boulton, J. and Black, J. (2011). 'Those, that die by reason of their madness': dying insane in London, 1629-1830. History of Psychiatry, 23, 27-39.

Gale, C. and Howard, R. (2003). Presumed curable: an illustrated casebook of Victorian psychiatric patients in Bethlem Hospital. Petersfield: Wrightson Biomedical.

Murphy E (2001a) Mad farming in the metropolis. Part 1: A significant service industry in East London. History

of Psychiatry 12: 245-282.

\_\_\_\_\_\_, (2001b) Mad farming in the metropolis. Part 2: The administration of the old poor law of insanity in the City and East London 1800–1834. History of Psychiatry 12: 405–430.

O'Donohue, E. G. (1914). The Story of Bethlehem Hospital from its foundation in 1247. New York.

Russell, David (1997). Scenes from Bedlam: a history of caring for the mentally disordered at Bethlem Royal Hospital and the Maudsley. London: Baillière Tindall.

Smith L (2007) Lunatic Hospitals in Georgian England, 1750–1330. London: Routledge.

Stevenson, C. (1996) Robert Hooke's Bethlem. Journal of the Society of Architectural Historians, 55, 254-275.

Webster J (1843) Statistics of Bethlem Hospital, with remarks on Insanity. Medico-Chirurgical Transactions 26: 374–416.

White, J.G. (1899). Short history of Bridewell and Betnlem Royal Hospitals. London: C. E. Gray. (printed for private circulation)



# 5 Figures and Photos

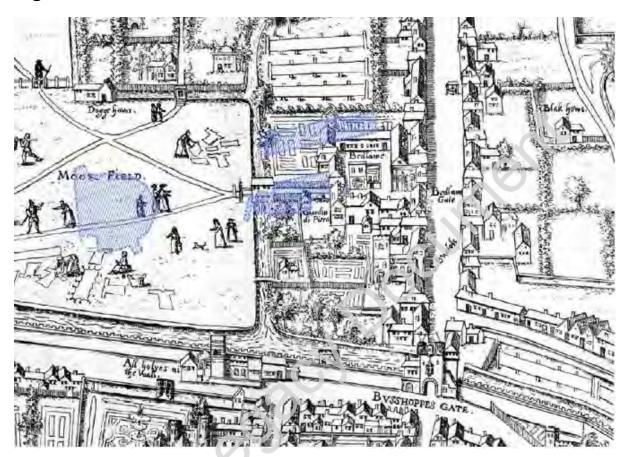


Figure 1: Extract Agas map of London 1553. Crossrail works are in blue. (Carver 2012, p.3)



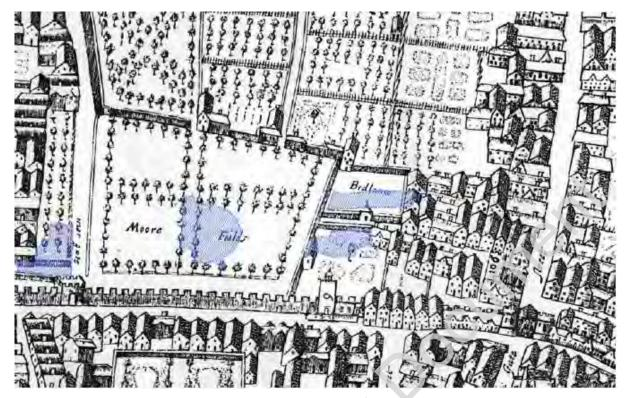


Figure 2: Extract of Fairthorne and Newcourt's map of London 1658. (Carver 2012, p. 4)



Photo 1: Burials found during the Liverpool Street excavations in 1985. Site code: LSS85. (MoLA)

Page 19 of 22





Photo 2: Record of Sarah Long's burial in the parish records of St. Ciles Cripplegate (London Metropolitan Archives, St Giles Cripplegate, Composite register, 1667 - 1672, P69/GIS/A/002/MS06419, Item 007)



Photo 3: Gravemarker found during 2012 Liverpool Street Excavations. Sarah Long wife of Sefton Long died in 1672. ( MoLA)

Page 20 of 22



# 6 Appendices

#### The history of burial records from parishregister.co.uk:

(http://www.parishregister.co.uk/about/history)

A burial record is any type of record or certificate that states the date and place an individual was buried. These records are available from 1538 onwards, and are recorded in Parish Registers. They are an invaluable resource for research because the census and official records of birth, marriage and death do not go back further than 1837.

History of Parish Registers

In 1538, Thomas Cromwell ordered that every baptism, marriage and burial should be recorded. As we have seen, both Civil Registration and Census Returns run out when you get back to 1837, and rarely provide information relevant before 1800. At this stage you need to turn to Parish Records; these date back to 1538 when Cromwell, at the Court of Henry VIII, ordered that every wedding, baptism and burial should be recorded.

Early records were made on paper but from 1558 parchment was used, and the older records were supposed to have been copied, although some never were and have been lost. From 1597 a second copy had to be made and sent to the Bishop - these transcripts are often in better condition and written more legibly.

There may be gaps in Parish Registers between 1553 and 1553 and the Catholic Mary Tudor was on the throne and between 1642 and 1660 during the English Civil War and Commonwealth.

#### Calendar Changes

Researchers of the 18th Century will probably come across the confusion caused by the change of dating system. In 1751 England and Wales were still using the old style, Julian calendar, which began each year on March 25th. Nost of Europe has changed to the new style, Gregorian calendar, and so England also decided to change. This meant that 1751 commenced on March 25th and ended on December 31st, and was only nine months long. Many register entries before and during this period made between January 1st and March 24th have a double entry (e.g. Jan 1st 1750 may be shown as Jan 1st 1750/51.)

**TimeLine** 

<u>1500s</u>

1538

Cromwell, from the court of Henry VIII, ordered that every wedding, baptism and burial was to be recorded.

1553

There may be gaps in Parish Registers between 1553 and 1558 and the Catholic Mary Tudor was on the throne.

1558

Although early records were made on paper, in 1558 parchment was used, and the older records were supposed to have been copied (although some never were and have been lost).

1597

A second copy of the records had to be made and sent to the Bishop.

Page 21 of 22



1600s

1642

There may be gaps in the records during the English Civil War and Commonwealth (1642-1660), as records were poorly kept or hidden, and some have been lost.

1678

Between 1678 and 1814 an affidavit was required to be sworn that when buried, the deceased was buried in wool or a fine of £5 was given.

1700s

1751

Calendar changes - One calendar year became Jan 1st to 31st December, rather than having each year start on March 25th.

1783

A stamp duty of 3 pence was imposed on every entry, although paupers were exempt. Tax evasion naturally occurred, and the Act was repealed in 1794, and declared unsuccessful.

1800s

1812

Baptisms, marriages and burials were entered in separate, specially printed books, eight entries per page and including more information.

1837

Civil registration is introduced